20076-02-002

Proposed Residential Development at Lands at Capdoo & Abbeylands, Clane, Co. Kildare

ROAD SAFETY AUDIT STAGE 1 / 2

December 2020



CONSULTING

7, Ormonde Road Kilkenny. R95 N4FE

Tel: 056 7795800 info@roadplan.ie

1. **INTRODUCTION**

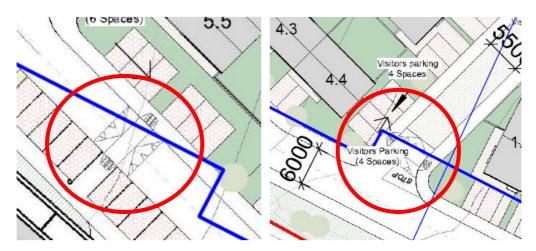
- 1.1 This report describes a Stage 1 /2 Road Safety Audit carried out on the proposed residential development at Lands at Capdoo & Abbeylands, Clane, Co. Kildare on behalf of Westar Investments Limited. The audit was carried out on the 07th of December 2020 in the offices of Roadplan Consulting, Kilkenny.
- 1.2 The audit team members were as follows:-
 - George Frisby, BE CEng MIEI Auditor Number GF51255
 - Richard Frisby, BSc AEng MIEI Auditor Number RF1337391
- 1.3 Both audit team members visited the site. The audit comprised an examination of the drawings relating to the scheme supplied by Westar Investment Ltd. and an examination of the site.
- 1.4 This Stage 1 / 2 Audit has been carried out in accordance with the relevant sections of TII GE-STY-01024. The team has examined only those issues within the design relating to the road safety implications of the scheme, and has therefore not examined or verified the compliance of the design to any other criteria.
- 1.5 All of the problems described in this report are considered by the audit team to require action in order to improve the safety of the scheme and minimise accident occurrence.
- 1.6 Appendix A describes the audited drawings.
- 1.7 The brief of the audit covers the proposed access to the residential development and crèche block from Brooklands Housing Estate access road, the proposed access at Alexander Walk and the proposed internal layout of the residential development (indicated in red on the site layout drawing) and the crèche development.

20079-02-002 RSA 1/2 December 2020

2. **STAGE 1/2 AUDIT**

2.1 **Problem**

There are 2 no. locations where a raised ramp is provided adjacent to parking spaces. Drivers of vehicles may have difficulty in accessing these parking spaces which may contribute to a collision at these locations. In addition, it is unclear whether adequate inter-visibility is provided between drivers of vehicles approaching the pedestrian crossings and pedestrians stopped waiting to cross at the pedestrian crossings. Obstructions to visibility may include planting and parked vehicles adjacent to the pedestrian crossings.



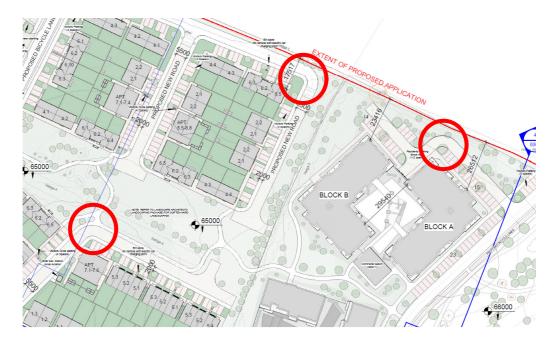
Recommendation

Ensure the raised ramps do not interfere with drivers of vehicles accessing the parking spaces and ensure adequate inter-visibility is provided between drivers of vehicles approaching the pedestrian crossings and pedestrians stopped waiting to cross at the pedestrian crossings.

2.2 **Problem**

A Low radius bend is proposed at a number of locations within the proposed development. Two vehicles may have difficulty in passing one another at these location which may lead to a side swipe collision. Stopping sight distance at the bend may also be restricted by the proposed parking and boundary treatment on the inside of the bend.

20079-02-002 RSA 1/2 December 2020 2

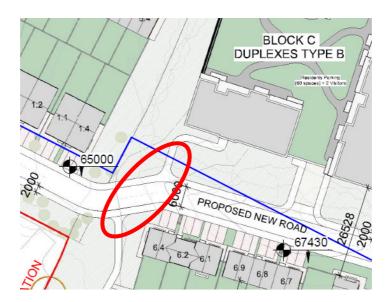


Recommendation

Revise the layout at the bend to ensure that two vehicles can safely pass one another and that adequate stopping sight distance is provided.

2.3 **Problem**

A pedestrian crossing is proposed adjacent to duplex dwellings at block C. However, the footpath on either side of the crossing do not align with one another which may lead to difficulties for visually impaired pedestrians crossing at this location



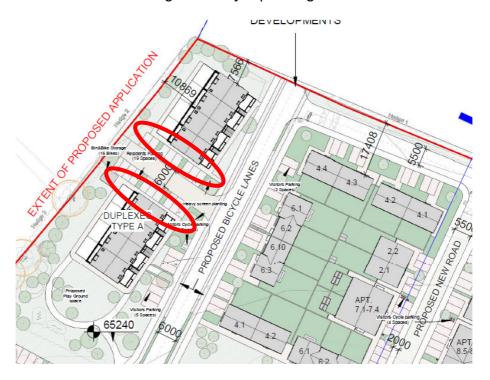
Recommendation

Revise the layout of the pedestrian crossing at this location to ensure that the correct alignment is provided.

20079-02-002 RSA 1/2 3 December 2020

2.4 **Problem**

Adequate footpath width is not provided to cater for pedestrians travelling from the parking spaces to the duplex dwellings located in the north western section of the development. This may will lead to pedestrians stepping out onto the carriageway where they would be at an increased risk of being struck by a passing vehicle.



Recommendation

Provide adequate footpath width at these locations to cater for pedestrian movement.

2.5 **Problem**

Road markings and signage are not shown to be provided at all the internal junction within the proposed development. This may lead to collisions at the junctions as priority at the junctions may be unclear.

Recommendation

Provide adequate junction control to clearly define vehicular priority at all the internal junctions.

2.6 **Problem**

Crossing facilities such as tactile paving and dropped kerbs are not shown to be provided for pedestrians at the public road and within the proposed development.

20079-02-002 RSA 1/2 December 2020 4

Recommendation

Provide dropped kerbs and tactile paving at the access junction, at the junctions within the proposed development, and at other locations within the development where pedestrians are expected to cross.

2.7 **Problem**

No street lighting is not shown to be provided within the proposed development. Road safety would be enhanced with the provision of street lighting.

Recommendation

Provide adequate street within the proposed development.

20079-02-002 RSA 1/2 December 2020 5

3. AUDIT TEAM STATEMENT

3.1 We certify that we have examined the drawing listed in Appendix A and have inspected the site. This examination has been carried out with the sole purpose of identifying any features of the design that could be removed or modified to improve the safety of the scheme.

Signed	George Frisby
Date07 th December 2020	
Signed	Richard Frisby

Date07th December 2020......

20079-02-002 RSA 1/2 December 2020 6

APPENDIX A

List of Drawings Examined

The following drawing numbered have been provided electronically in Pdf and format by Westar Investment Ltd.

Drawing number	Rev	Drawing title
PE20057-CWO-ZZ-ZZ-DR-A-0001	P09	Proposed Site Layout

20079-02-002 RSA 1/2 December 2020 7

SAFETY AUDIT FEEDBACK FORM

Scheme: Residential Development at Brooklands, Clane, Co Kildare

Document Number: 20079-02-002

Audit Stage: 1/2

Date Audit Completed: 07th December 2020

Paragraph No. in Safety Audit Report Problem accepted (yes/no)	ي .	To Be Completed By Designer			
	Recommended measure accepted (yes/no)	Describe alternative measure(s). Give reasons for not accepting recommended measure	Alternative measures or reasons accepted by auditors (yes/no)		
2.1	Yes	Yes	Raised ramps have been re-located		
2.2	No	No	Roads were designed with low radius corners in accordance with DMURS, with the intention of slowing traffic within Home-zone areas	NOTED	
2.3	YES	YES	Footpath re-aligned to ensure correct alignment		
2.4	No	No	This is a shared home-zone space	NOTED	
2.5	YES	YES	Road markings and signage shown on roads drawing	3 al-case as account,	
2.6	YES	YES	Tactile paving shown on roads drawings		
2.7	YES	YES	Public Lighting shown on roads drawing		

Safety Audit Signed off	biland	Design Team Leader		
Print Name	Brian Connolly	•	Date	10-12-20
Safety Audit Signed off	Whe hold	Employer		
Print Name	William Fadden		Date	10-12-20
Safety Audit Signed off	George Enists	Audit Team Leader		
Print Name	GEORGE FRSIBY		Date	11/12/2020
Please comp	lete and return to:	Roadplan Consulting Ltd. 7, Ormonde Road Kilkenny E-mail: info@roadplan.ie		



THE COPYRIGHT OF THIS DRAWING IS VESTED WITH CW O'BRIEN ARCHITECTS LIMITED AND MUST NOT BE COPIED OR REPRODUCED WITHOUT THE CONSENT OF THE COMPANY.

FIGURED DIMENSIONS ONLY TO BE TAKEN FROM THIS DRAWING. DO NOT SCALE.

ALL CONTRACTORS MUST VISIT THE SITE AND BE RESPONSIBLE FOR CHECKING ALL SETTING OUT DIMENSIONS AND NOTIFYING THE ARCHITECT OF ANY DISCREPANCIES PRIOR TO ANY MANUFACTURE OR CONSTRUCTION WORK.

NOTES:

SITE BOUNDARY SITE AREA = 103,626 m² / 10.36 H.A LAND OWNERSHIP EXTENDS BEYOND DRAWING. FUTURE DEVELOPMENT

DEVELOPMENT SCHEDULE	
UNIT	QUANTITY
4 Bed - Semi-Detached Unit Type A	12
4 Bed - Semi-Detached Unit Type B	08
3 Bed - Semi-Detached Unit Type A	18
3 Bed - Semi-Detached Unit Type B	20
3 Bed - Detached Unit	01
3 Bed - Terrace	39
2 Bed - Terrace	23
2 Bed - Maisonette	12
1 Bed - Maisonette	08
Duplexes	56
Apartment Block A&B	94
Apartment Block C	09
Apartment Block D	23
Apartment Block & Creche	10
GRAND TOTAL =	<u>333 units</u>

P09	08/12/2020	Revision of tree impact 01	
P08	07/12/2020	Revision of tree impact	
P07	25/11/2020	Draft Issue for planning	vm
P06	20/11/2020	Revision of Phase 1 Layout	
P05	04/11/2020	Hedge 10 Revision	vm
P04	02/11/2020	Revision of south-western corner	vm
P03	30/10/2020	Revision of comments	VM
P02	28/10/2020	Revision of parking spaces	vm
P01	08/12/2020	Issue for Planning	VM
Rev	Date	Description	Issued By

Project Stage

Planning

Westar Investments Ltd.

Residential SHD Development @ Clane

Drawing Title:

Proposed Site Plan

VM	JM	Paper Size A1	As indica	@A1 ated	Date 08/12/2	020
Project No.		Drawing No.		Classification		Revision
PE200	057	0001				P09

PE20057-CWO-ZZ-ZZ-DR-A-0001

S1 - Suitable For Coordination



No.1 Sarsfield Quay, Dublin 7, D07 R9FH t: 01 518 0170 e: admin@cwoarchitects.ie Dublin I Cork I Galway I London I UK & Europe + www.cwoarchitects.ie

Please consider the environment before printing this sheet